



Towards a Preliminary Plan

Walkable Novi Committee April 20, 2023

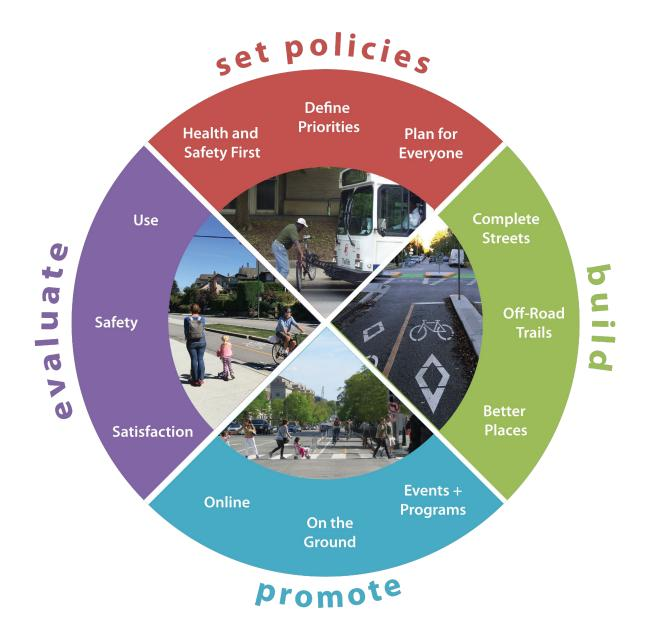
Where we Are



Combining findings of the Inventory and Analysis and combining with Community Input to shape the Preliminary plans



Plan Elements



 We will be using this framework as we develop the Preliminary Plan



Policies Health and Safety First



Create an environment that encourages walking and bicycling

- Landscaping, benches, trash receptacles, etc.
- Address personal safety concerns
 - Lighting, patrol or remote areas, call boxes?
- Employ best practices
 - HAWK Signals, RRFB, Crossing Islands
 - More separated bicycle facilities





PoliciesDefine Priorities

Active Mobility Plan 2023

Dangerous Gaps

- Landscaping, benches, trash receptacles, etc.
- Connecting to Destinations
 - Civic and private
- More Mid-block Crosswalks
 - Connecting Neighborhood Entrances
- Crosswalk Enforcement





PoliciesPlan for Everyone

Truly Accessible Routes

- Strengthen snow and ice removal policies
- Improve surface of existing trails
- Vegetation management

Supporting Infrastructure

- Restrooms, water, and benches
- All Age and Ability Bicycle Network(s)
 - Also provide for on-road cyclists








BuildComplete Streets

Active Mobility Plan 2023

- Complete Sidewalk / Pathway System
 - Along primary roads and in neighborhoods
- Incorporate Sustainability Elements
 - More street trees, bioswales, low maintenance plant materials
- All Age and Ability Bicycle Network(s)
 - Also provide for on-road cyclists
- Update Pavement Marking Plan
 - Reflect new standards
- Accommodate Transit and Transit Stops





BuildOff-Road Trails

- Create a Wayfinding System
 - Tie into a regional system
- Remove Hazards
 - Abrupt turns, gates, blind curves, etc.
 - Address dog waste issue
- Address Gaps within City and to Regional Trails







BuildBetter Places



Community Gardens

- Build around rest areas
- Sculpture Gardens
 - Can be placed along a trail
- Interpretive Areas
 - Natural and historical





Promote Online

Active Mobility
Plan 2023

- Events
- Group Rides
- Downloadable Maps and Routes





PromoteOn the Ground

Active Mobility Plan 2023

- Wayfinding System
 - Heads-up navigation
- Basic Safety Message Signs
 - Along the trail
- Information Kiosks






Promote Events + Programs



- Group Rides
 - Could be a Walkable Novi event
- Support and Promote Local Walking and Bicycling Clubs





EvaluateUse



- Year-round Counters
 - Real-time feedback kiosks
- Seasonal Count Days
 - Volunteer led
- Incorporate Data into Dashboard






Evaluate Safety



- Yearly Review of Bicycle and Pedestrian Crash Reports
- Incorporate Data into Dashboard





EvaluateSatisfaction



Yearly Community Survey

- Just a few questions focusing on progress
- May be incorporated into community survey

Implement an Issue Reporting System

- Something like See Click Fix
- Needs to have a feedback and accountability element
- Incorporate Data into Dashboard



Next Steps



Combining findings of the Inventory and Analysis and combining with Community Input to shape the Preliminary plans